

Project Roadway: Main Street

Project Extents: 2100 South to 700 South

These plans represent a concept developed by the Salt Lake City Transportation Division.

For questions or comments, please contact the project team in the Salt Lake City Transportation Division.



Not To Scale

FAS NO.:

PREPARER #: SLC CORP

DRAWING FILE NAME:

DRAWN BY:

CHECKED BY:

Striping Plan

Sheet 1/20

BINDING



Project Roadway: Main Street

Project Extents: 2100 South to 700 South

These plans represent a concept developed by the Salt Lake City Transportation Division.

For questions or comments, please contact the project team in the Salt Lake City Transportation Division.



Not To Scale

Striping Plan

Sheet 2/20



Project Roadway: Main Street

Project Extents: 2100 South to 700 South

These plans represent a concept developed by the Salt Lake City Transportation Division.

For questions or comments, please contact the project team in the Salt Lake City Transportation Division.



Not To Scale

Main St Restriping Project

Date: 5/19/2022

SALT LAKE CITY CORPORATION

	JOB		Δ.		

Striping Plan

Sheet 3/20



Project Roadway: Main Street

Project Extents: 2100 South to 700 South

These plans represent a concept developed by the Salt Lake City Transportation Division.

For questions or comments, please contact the project team in the Salt Lake City Transportation Division.



Not To Scale

P.U. JOB #: N/A
FAS NO.:
PREPARER #: SLC CORP.
DRAWING FILE NAME:
DRAWN BY:
CHECKED BY:
SHEET TITLE:

Striping Plan

ET IDENTIFIER:

Sheet 4/20



Project Roadway: Main Street

Project Extents: 2100 South to 700 South

These plans represent a concept developed by the Salt Lake City Transportation Division.

For questions or comments, please contact the project team in the Salt Lake City Transportation Division.



Not To Scale

FAS NO.:

PREPARER #: SLC CORP.

DRAWING FILE NAME:

DRAWN BY:

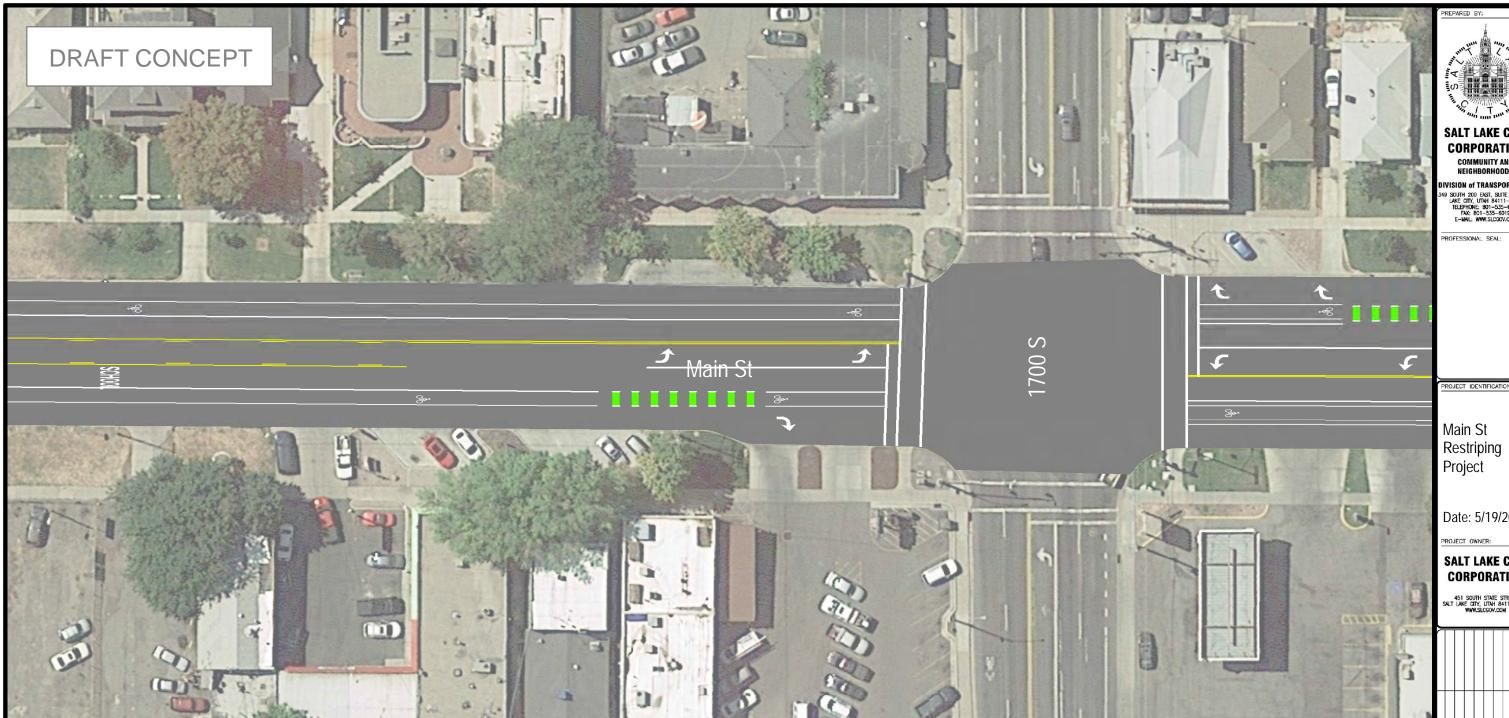
CHECKED BY:

SHEET TITLE:

Striping Plan

Sheet 5/20

SHEEL



Project Roadway: Main Street

Project Extents: 2100 South to 700 South

These plans represent a concept developed by the Salt Lake City Transportation Division.

For questions or comments, please contact the project team in the Salt Lake City Transportation Division.



Not To Scale

Project Date: 5/19/2022 **SALT LAKE CITY** CORPORATION

Striping Plan

Sheet 6/20



Project Roadway: Main Street

Project Extents: 2100 South to 700 South

These plans represent a concept developed by the Salt Lake City Transportation Division.

For questions or comments, please contact the project team in the Salt Lake City Transportation Division.



Not To Scale

Striping Plan

Sheet 7/20



Project Roadway: Main Street

Project Extents: 2100 South to 700 South

These plans represent a concept developed by the Salt Lake City Transportation Division.

For questions or comments, please contact the project team in the Salt Lake City Transportation Division.



Not To Scale

Striping Plan

Sheet 8/20



Project Roadway: Main Street

Project Extents: 2100 South to 700 South

These plans represent a concept developed by the Salt Lake City Transportation Division.

For questions or comments, please contact the project team in the Salt Lake City Transportation Division.



Not To Scale

NEIGHBORHOODS

DIVISION of TRANSPORTATION
39 SOUTH 200 EAST, SUITE 150 SALT
LAKE OTTY, UTAH 84111-5502
TELEPHONE: 391-359-4030
FE-MAIL: WINNISLOGOV.COM

PROFESSIONAL. SEAL:

PROJECT IDENTIFICATION:

Main St Restriping Project

Date: 5/19/2022

PROJECT OWNER

SALT LAKE CITY CORPORATION

451 SOUTH STATE STREET LT LAKE CITY, LITAH 84111-21 WWW.SLCGOV.COM

JOB #:
JOB #: N/A
NO.:
PARER #: SLC CORP.

RAWN BY:

Striping Plan

Sheet 9/20

BINDING



Project Roadway: Main Street

Project Extents: 2100 South to 700 South

These plans represent a concept developed by the Salt Lake City Transportation Division.

For questions or comments, please contact the project team in the Salt Lake City Transportation Division.



Not To Scale

Striping Plan

Sheet 10/20



Project Roadway: Main Street

Project Extents: 2100 South to 700 South

These plans represent a concept developed by the Salt Lake City Transportation Division.

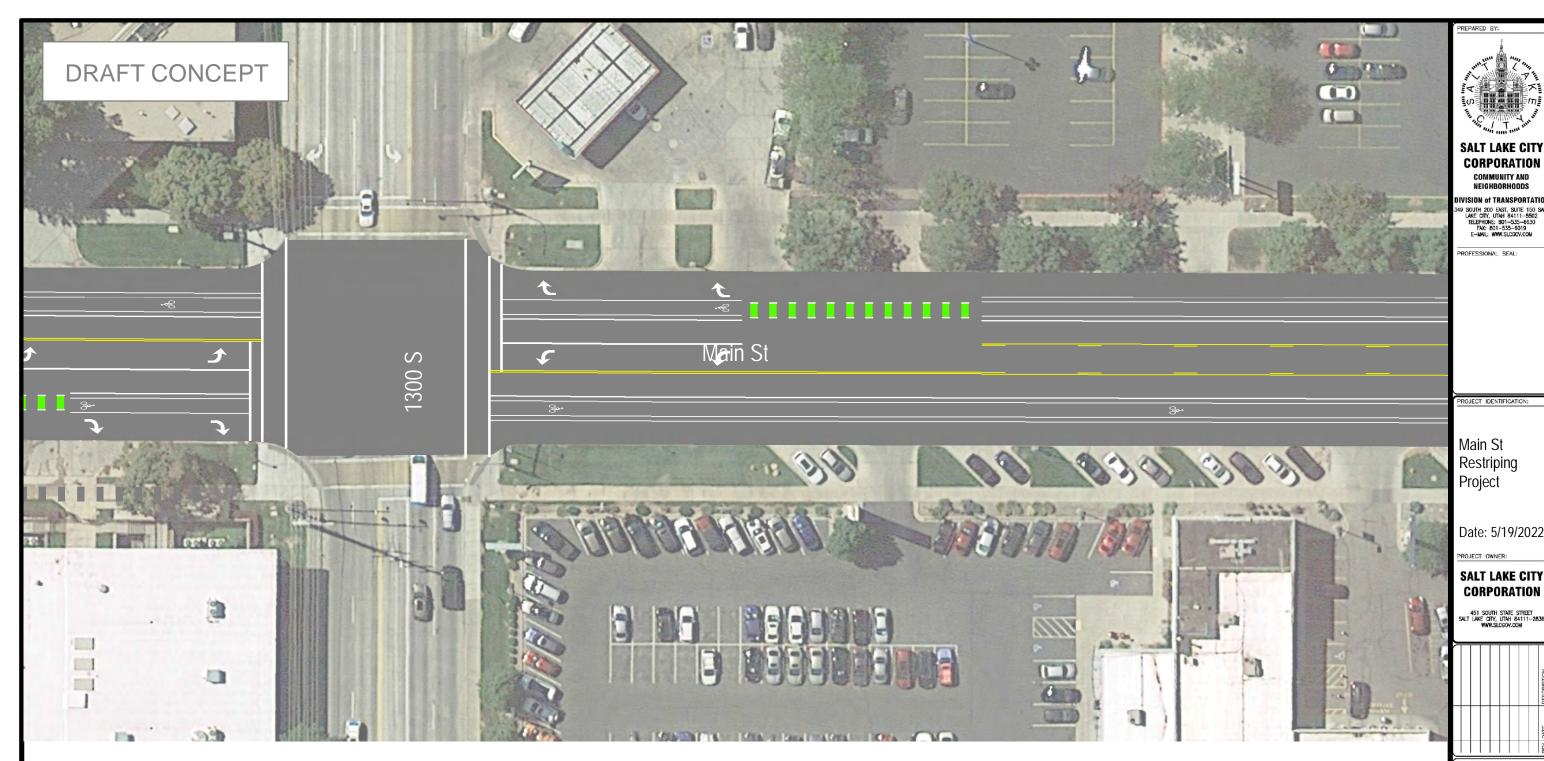
For questions or comments, please contact the project team in the Salt Lake City Transportation Division.



Not To Scale

Striping Plan

Sheet 11/20



Project Roadway: Main Street

Project Extents: 2100 South to 700 South

These plans represent a concept developed by the Salt Lake City Transportation Division.

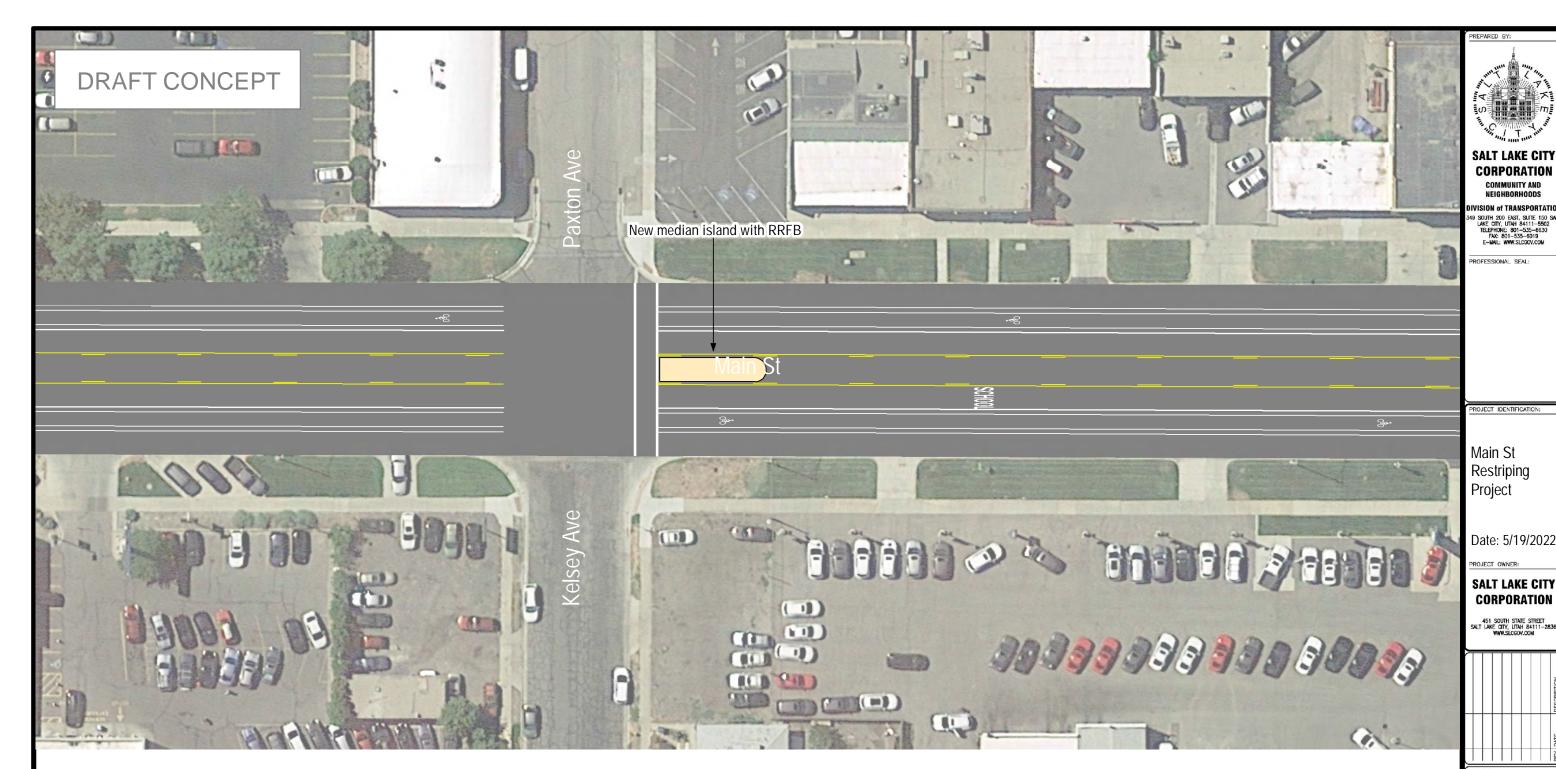
For questions or comments, please contact the project team in the Salt Lake City Transportation Division.



Not To Scale

Striping Plan

Sheet 12/20



Project Roadway: Main Street

Project Extents: 2100 South to 700 South

These plans represent a concept developed by the Salt Lake City Transportation Division.

For questions or comments, please contact the project team in the Salt Lake City Transportation Division.



Not To Scale

Striping Plan

Sheet 13/20



Project Roadway: Main Street

Project Extents: 2100 South to 700 South

These plans represent a concept developed by the Salt Lake City Transportation Division.

For questions or comments, please contact the project team in the Salt Lake City Transportation Division.



Not To Scale

Striping Plan

Sheet 14/20



Project Roadway: Main Street

Project Extents: 2100 South to 700 South

These plans represent a concept developed by the Salt Lake City Transportation Division.

For questions or comments, please contact the project team in the Salt Lake City Transportation Division.



Not To Scale

Striping Plan

Sheet 15/20



Project Roadway: Main Street

Project Extents: 2100 South to 700 South

These plans represent a concept developed by the Salt Lake City Transportation Division.

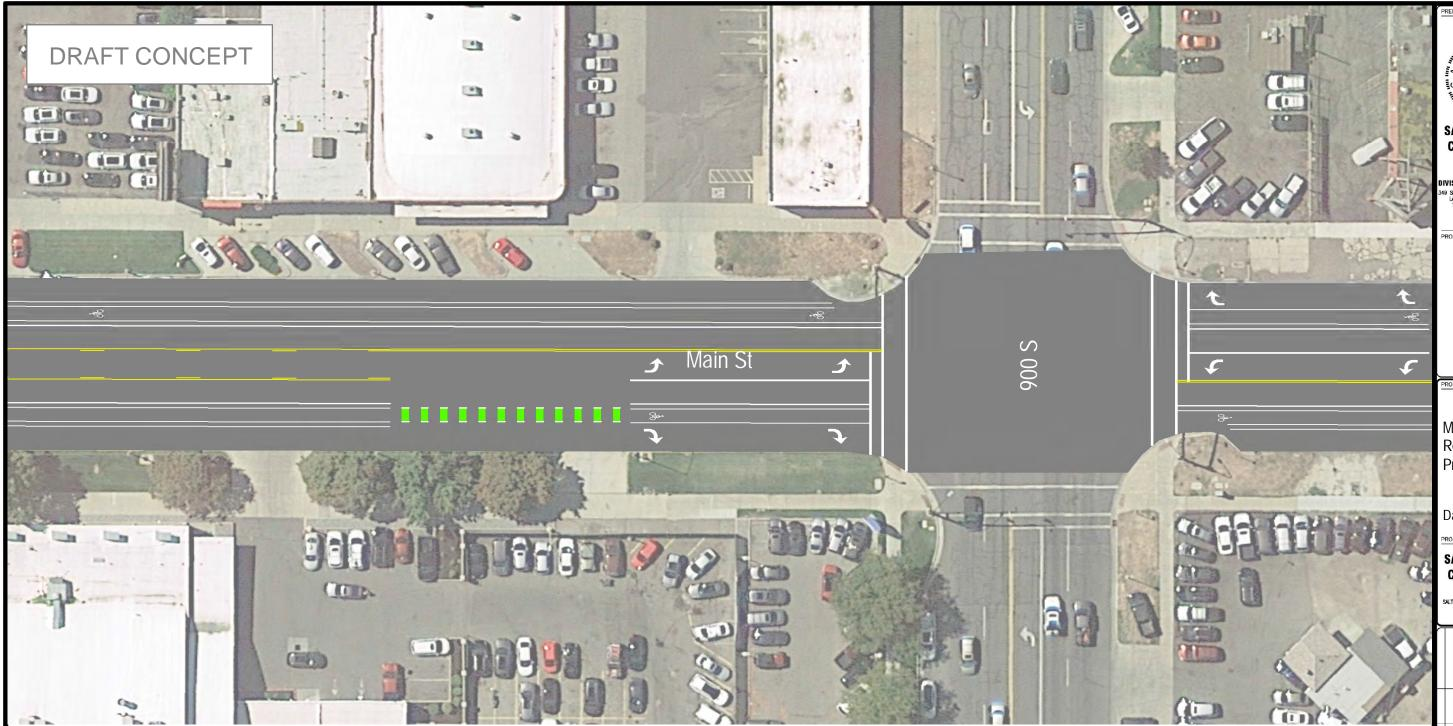
For questions or comments, please contact the project team in the Salt Lake City Transportation Division.



Not To Scale

Striping Plan

Sheet 16/20



Project Roadway: Main Street

Project Extents: 2100 South to 700 South

These plans represent a concept developed by the Salt Lake City Transportation Division.

For questions or comments, please contact the project team in the Salt Lake City Transportation Division.



Not To Scale

PROFESSIONAL SEAL:

PROJECT IDENTIFICATION:

Main St Restriping Project

Date: 5/19/2022

OJECT OWNER:

SALT LAKE CITY CORPORATION

451 SOUTH STATE STREET T LAKE CITY, UTAH 84111-2 WWW.SLCGOV.COM

						Turound
						Tree
						į
٧G	JC.	В	l:			
	100	n #	ы.	1.		

.U. JOB #: N/A
FAS NO.:
REPARER #: SLC CO

REPARER #: SLC CORP RAWING FILE NAME:

RAWN BY:

SHEET TITLE:

Striping Plan

EET IDENTIFIER:

Sheet 17/20



Project Roadway: Main Street

Project Extents: 2100 South to 700 South

These plans represent a concept developed by the Salt Lake City Transportation Division.

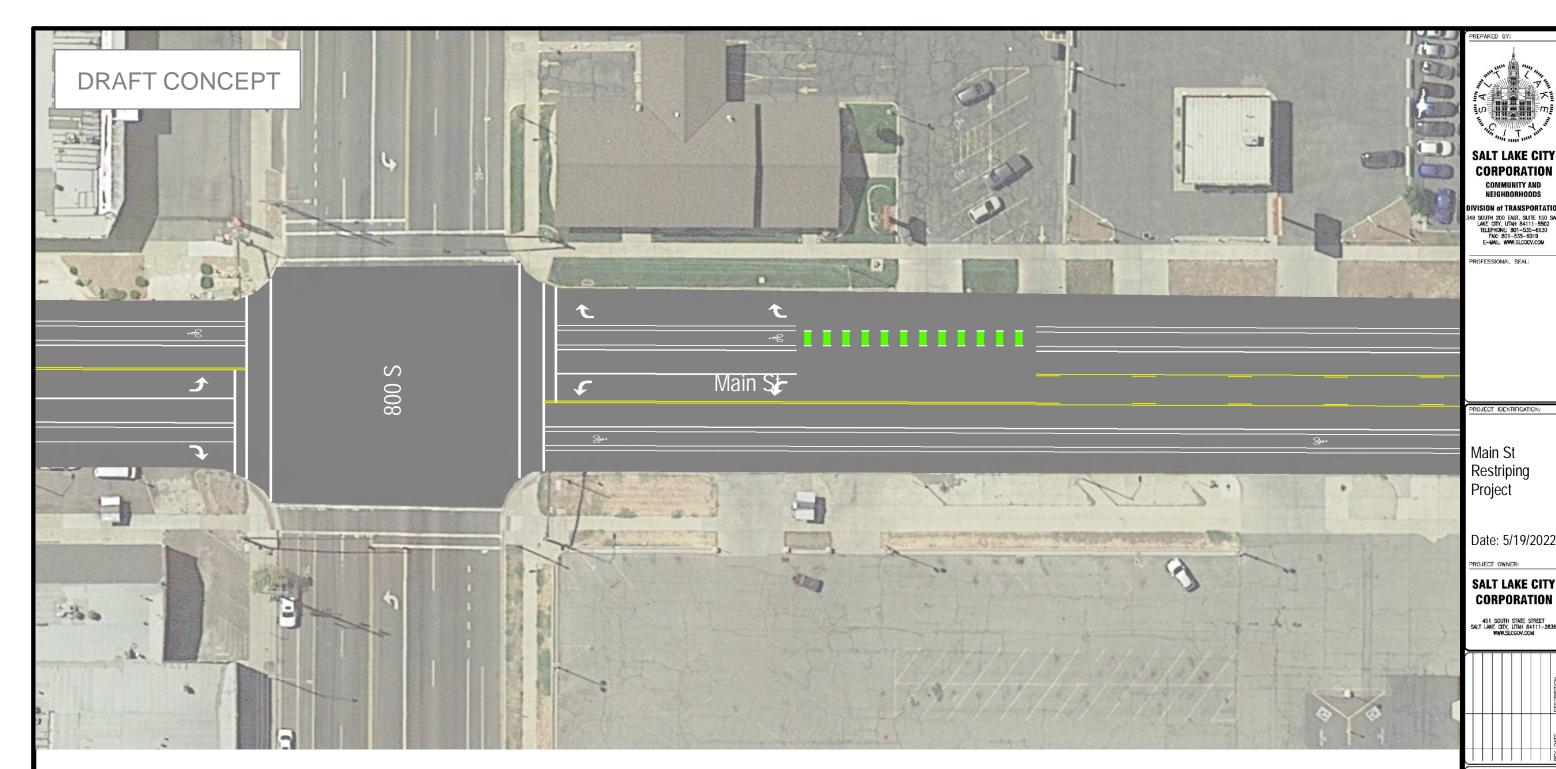
For questions or comments, please contact the project team in the Salt Lake City Transportation Division.



Not To Scale

Striping Plan

Sheet 18/20



Project Roadway: Main Street

Project Extents: 2100 South to 700 South

These plans represent a concept developed by the Salt Lake City Transportation Division.

For questions or comments, please contact the project team in the Salt Lake City Transportation Division.



Not To Scale

Striping Plan

Sheet 19/20



Project Roadway: Main Street

Project Extents: 2100 South to 700 South

These plans represent a concept developed by the Salt Lake City Transportation Division.

For questions or comments, please contact the project team in the Salt Lake City Transportation Division.



Not To Scale

Striping Plan

Sheet 20/20

BINDING